

Photo 1: Stream 1



Photo 2: Stream 2






Photo 3: Stream 3






Photo 4: Stream 4



Photo 5: Stream 5



Photo 6: Wetland A / B





Photo 7: Wetland C





Photo 8: Representative Open Water



Photo 9: Representative Streambank Erosion






Photo 10: Representative Streambank Erosion




Photo 11: Representative Streambank Erosion





Photo 12: Representative Streambank Erosion